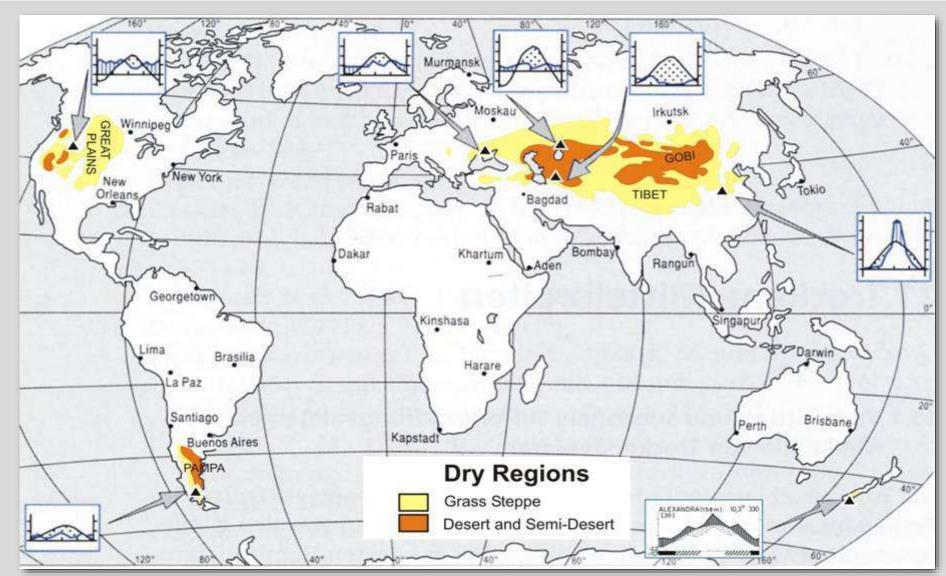


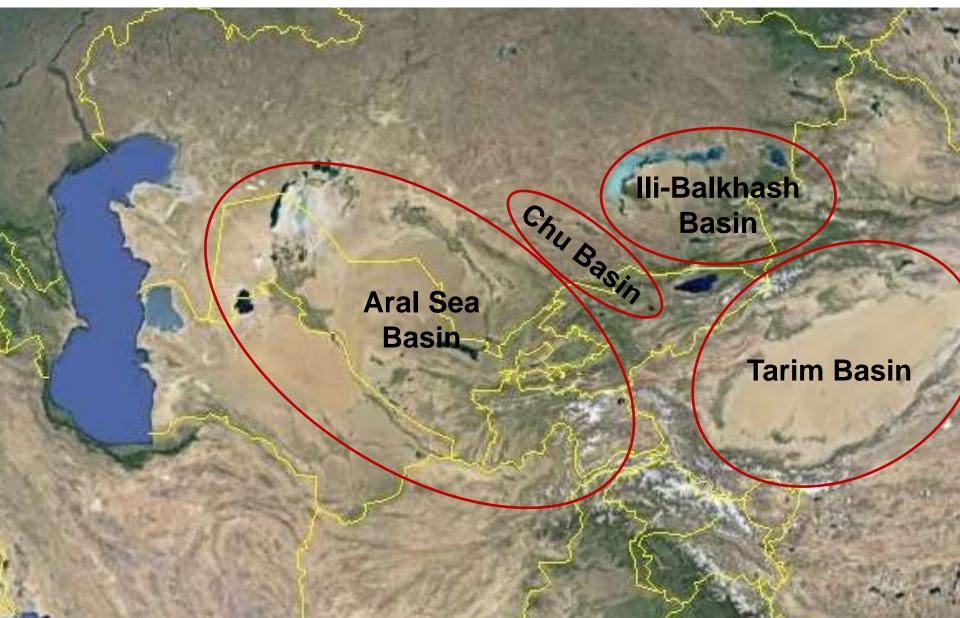
Central Asia – part of the winter-cold drylands





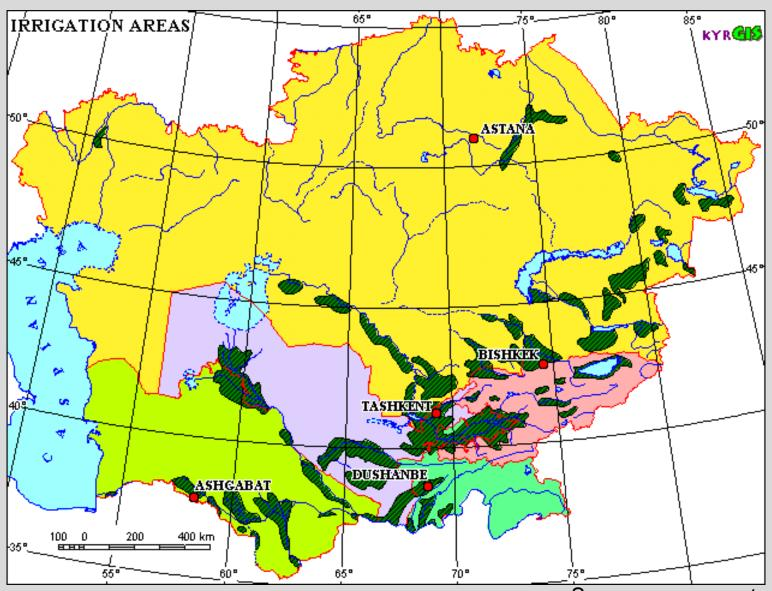
Central Asia: Region with the world's most and largest endorheic river basins





Irrigated lands: hot spots of population density dependent on rivers

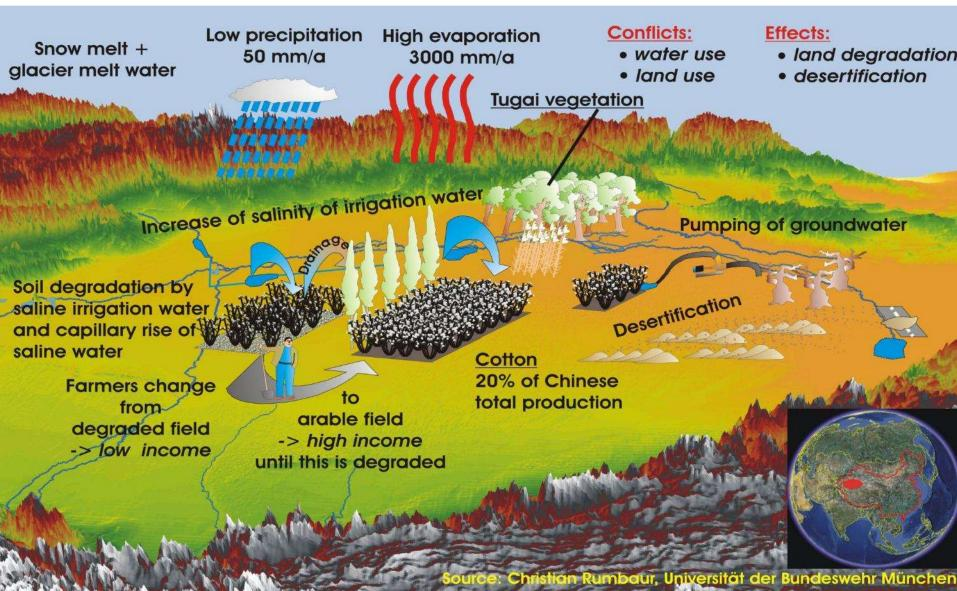




Source: www.cawater-info.net


Water resources in a typical endorrheic river basin in Central Asia (Figure: Tarim Basin)



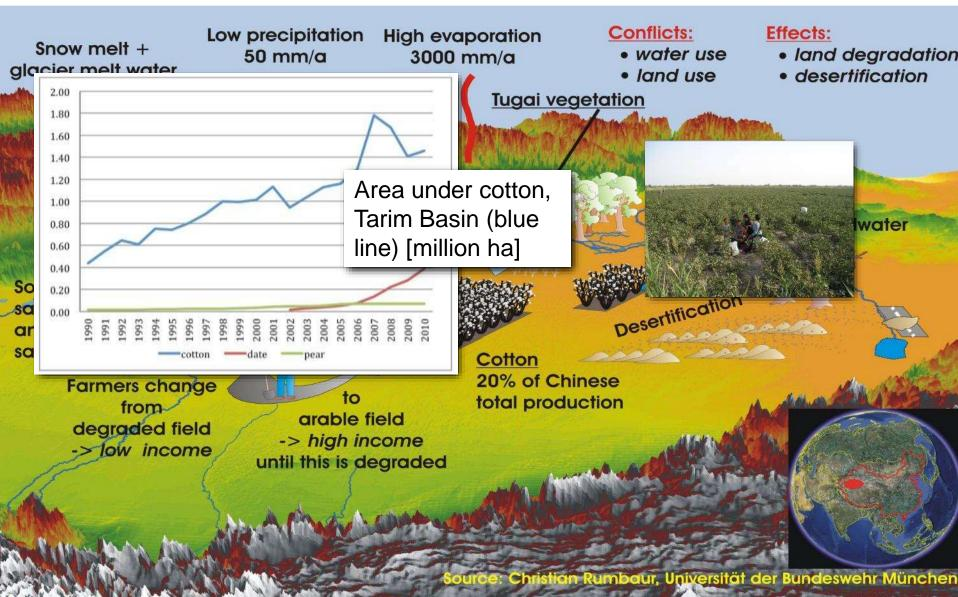


Water resources in a typical endorrheic river basin in Central Asia

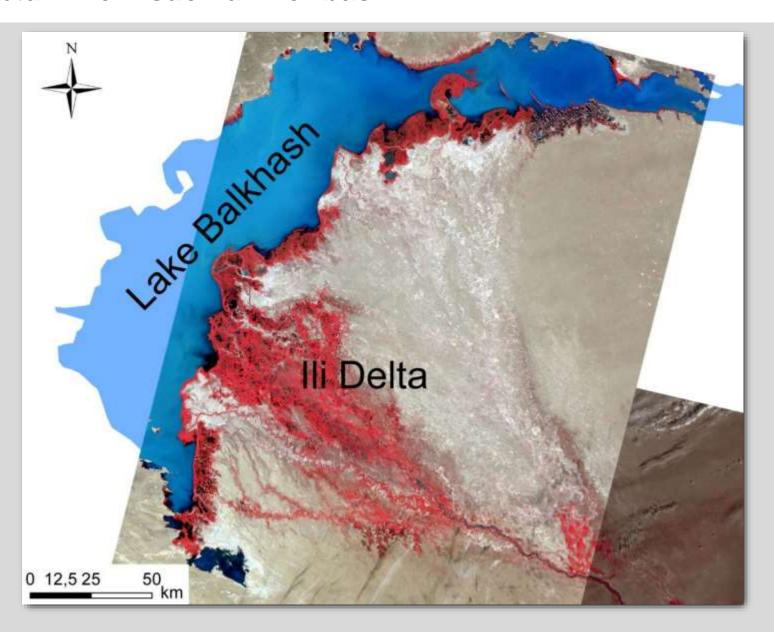




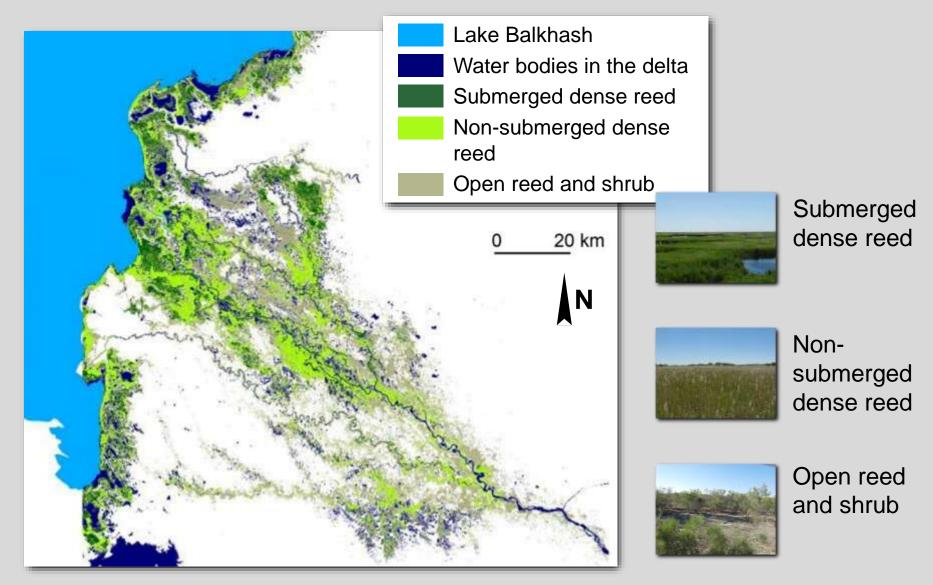




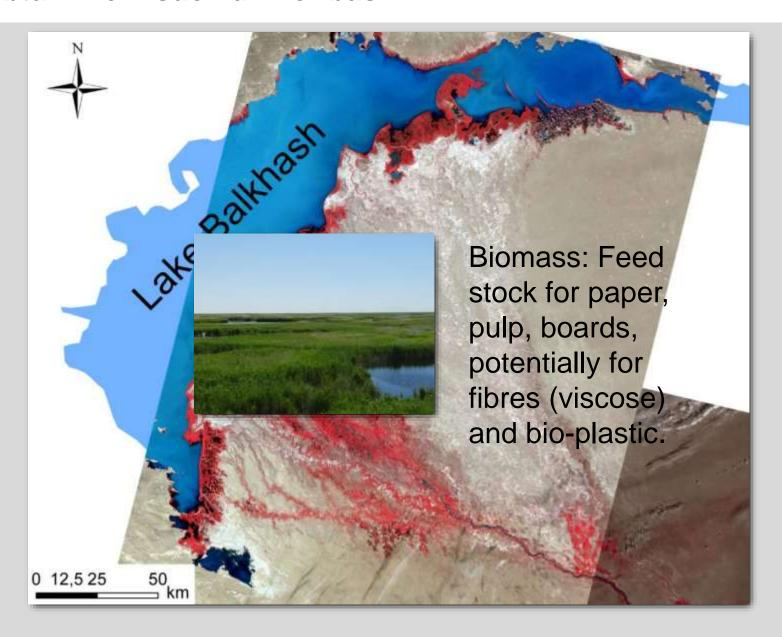




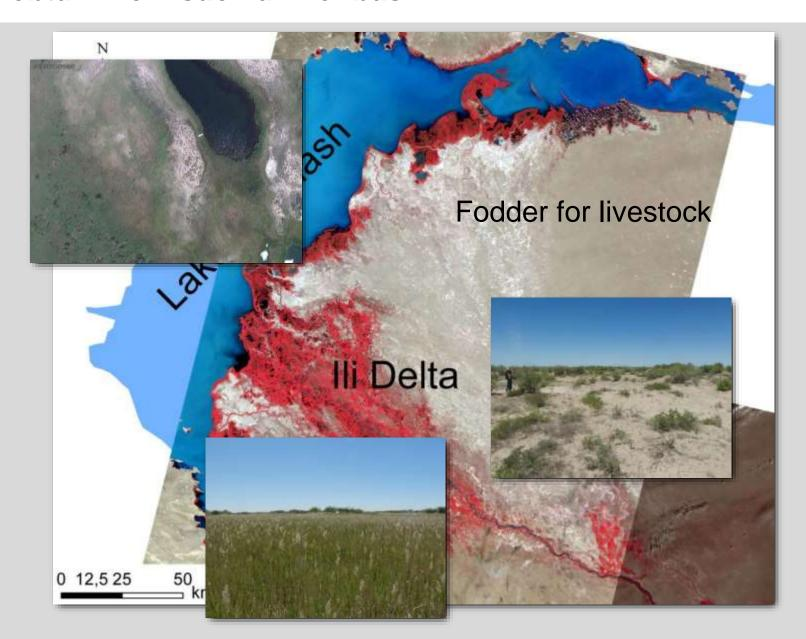




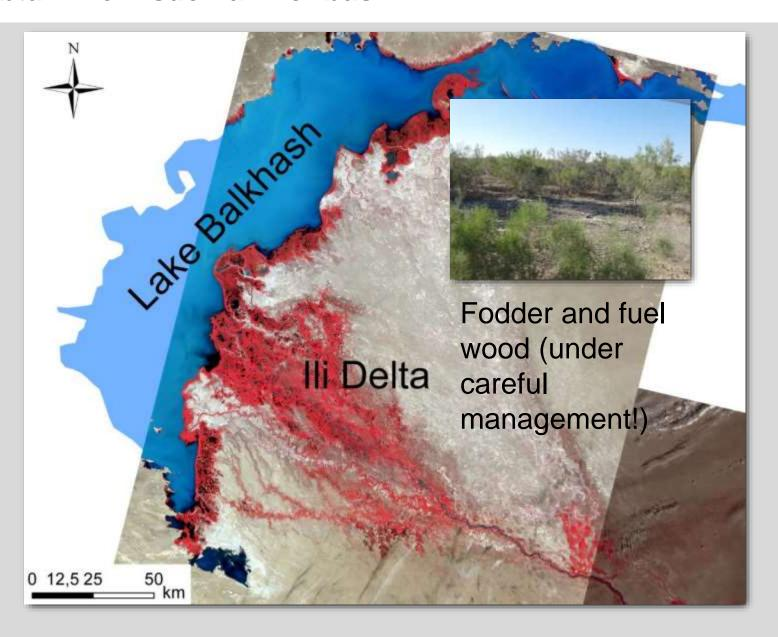






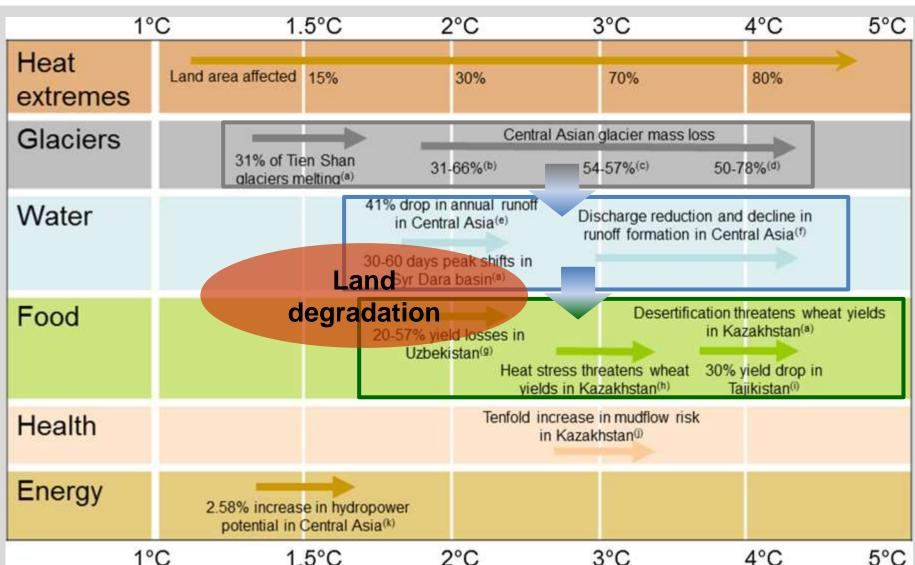






Climate change and its effects





Reyer, C.P.O., Otto, I.M., Adams, S., Albrecht, T., Baarsch, F., Cartsburg, M., Eden, A., Ludi, E., Marcus, R., Mengel, M., Mosello, B., Robinson, A., Schleussner, C.-F., Serdeczny, O., Stagl, J. Climate change impacts in Central Asia and their implications for development. *Regional Environmental Change*, **2015**, doi 10.1007/s10113-015-0893-z.

Salinization and desertification







Reduced river runoff – enhanced desertification



Climate change -> glacier melt is expected to result in reduced river runoffs and reduced water supply to agriculture and natural ecosystems.

Competition over water between upstream and downstream countries and regions may aggravate the results of climate change.

In conclusion, we have to be prepared for enhanced water stress and water scarcity impacting on land use and the most productive ecosystems of Central Asia.

Answers how do we address this



Technical solutions:

Improve irrigation infrastructure, from main channels down to implementation of drip irrigation.

Improved crops:

Breed and use more drought and salt resistent crops and varieties.

Agroforestry:

Tree wind breaks and trees that shade crops.

Make use of native plant species

-> phreatophytes

What are phreatophytes?





Phreatophytes are plant species that adapt to dry climate by using the groundwater and/or the water from the water saturated zone in the soil.

Plant species	Maximum	Maximum EC
	groundwater depth	(indicator for salt)
	[m]	[mS/cm]
Populus euphratica	10.7	8.7
Tamarix ramosissima	10.5	25.5
Phragmites australis (reed)	5.5	3.4
<i>Apocynum pictum</i> (White Kendyr)	6	5.3

Kendyr / Kutra – a promising phreatophyte: Fibres for textile and medicinal applications



A. pictum (White Kendiyr), Lopnor, Xinjiang, China



A. venetum (Red Kendiyr), Ili Delta, Kazakhstan

Kendyr / Kutra – a promising phreatophyte: Fibres for textile and medicinal applications



Fibres are extracted from the stem and have similar properties like cotton.

Salt tolerance:

Fibers can by harvested from places that have become too saline for cotton.

Phreatophyte:

Irrigation is not needed, as long as groundwater levels are maintined.

Fiber extraction





Kazakhstan harbours 2 million ha of reed beds under its arid climate:

Potential for fodder, paper and pulp, boards, possibly for fibers (viscose) and bio.plastic.



